



Welcome Guest

# Log In

User Name: RWUDev

Password:

Log In



Home User Area



Right of Way & Utilities Management System

Reports

Welcome: RWUDev [Change Password]

[Logout]

ogout	
Search F	Projects in RWM System
Origination	
Select C	origination Type
District/Iter	n Number:
Select D	District
	~
Status:	
CAIL	
<ul><li>Active</li></ul>	e
C Clos	ed
O Inact	ive
Search	Cancel Search
Search	

Actions

Create a Project

Query Remaining Funds

### HOME

Links

### Mission Statement

To provide fair and equitable treatment of citizens, professional acquisition of right of way, orderly relocation of affected families, businesses, utilities and safety improvements to highway railroad crossings.

### **Acquisition Branch**

The Acquisition Branch processes all programming of projects for right of way activities. This includes secure contracts with right of way consultants, review and process right of way payments and condemnation requests from the district right of way offices, district attorneys and right of way consultants. The Acquisition Branch conducts oversight of right of way acquisition activities by district offices and consultants for compliance with policies and procedures of the Division. As well provide needed assistance for interpretation and application of these guidelines. The Acquisition Branch also maintain plans and parcel files for all active projects, provide direct technical assistance to users of the Division's online computer data base system and assist outside consultants with linking and troubleshooting.

### **Appraisal Branch**

The Constitution of Kentucky states that no one's property shall be taken or applied to public use without payment of just compensation. Just compensation is best measured through an orderly and objective process rather than arbitrarily choosing a number based on subjective opinion. This is the appraisal process.

The Appraisal Branch implements the appraisal phase of the acquisition program on a statewide basis. This includes prequalification of contract appraisers, contracting for appraisal services and then review of appraisal reports to ensure compliance with state and federal laws and policy and to confirm that proper appraisal procedures have been employed. The Appraisal Branch also receives, approves and distributes appraisals completed for the highway acquisition program. Technical training programs and guidance is also provided and, on occasion, appraisal work for other agencies is completed by the Appraisal Branch.





Right of Way & Utilities Management System Home User Area Reports Actions Admin Links Welcome: RWUDev [Logout] **Project Initiation** Select Origination Type Select District \* Origination Type: \*District: PRE 0 - Statewide Submit RWU 1 - Paducah SYP 2 - Madisonville 3 - Bowling Green 4 - Elizabethtown 5 - Louisville 6 - Covington 7 - Lexington 8 - Somerset 9 - Flemingsburg 10 - Jackson 11 - Manchester 12 - Pikeville





Project Initiation				
Project Initiated	successfully			
* Origination Type:	RWU	*District: 6 - Covin	ngton 🔽	
Project Informatio	n			
Project Manager:	Joe	Date Project Was Created:	7/29/2009	
Type of Work:	Select Work Type	Project Status:	Active	Y
Description:	Select Work Type		Description	Spell Check
	Curve Revision Land Slides		~	
	Minor Widening	Early Acquisition:		
eMars Number:	New Construction	Right of Way Clear?		
	Site Distance Improvement Unknown	Utilities needs Relocation?		
	Test	Plans Released?		
	1001	Item Number:	8002.10	
	on Add Route Information			





ight of Way & Utilities				NEW UNBRIDLED SPIRITY.
Home User Area	▶ Reports ▶ Action	s Admin	Links	
ome: RWUDev	Treports Predon	7.4411111	Lines	
ige Password]				
utl				
Projects in RWM System	Project Name 6-8002.10-RWU	Road Name		
on Type:	County Name	UPN#	EMARS# FEDERAL#	STATE#
J	Project Description:			
tem Number:		Ad	d Routes	
ct Item Number	Location Information			
Item Number				a complete la
	* County: Boone	* Prefix: PS	* Route: 1013	* Suffix: NONE
e	* Section: 0	* Road: ENGLEWOOD	DI .	▼
ed	500001110	TENGLEWOOD		_
ive	Range: o	0.1540		
Cancel Search	* BMP: 0	* EMP: 0.1540		
ound.				
	Save Cancel			
Results				
ects				
8002.10-RWU				
Project Management Project Information				
Appraisals Comp Sales				
E Approisas comp saics				





Right of Way & Utilities	Management System	
Home User Area	Reports Actions Admin	Links
Welcome: RWUDev	Maintain Personnel	
[Change Password]	Maintain Roles and Perm	niesione
[Logout]		iiosiono
Search Projects in RWM System Origination Type:	Project Name 6-8002 10-RWU Maintain Companies County Name	ERAL# STATE#
RWU	Project Description: Maintain Lookup Tables	
District/Item Number: 6 - Covington ▼	Add Routes	
Select Item Number	Location Information	
Status:	*County: Boone Prefix: PS Route: 1	013 Suffix: NONE
C All	County.   Bootie   Frenk.   Fo	Suma Noise
	* Section: 0 * Road: ENGLEWOOD PL	V
C Closed		
	Range: 0 0.1540 * BMP: 0 * EMP: 0.1540	
Search Cancel Search  1 Project found.		
	Save Cancel	
<< Back to Results  Projects		
□		
☐ Project Management		
Project Information		
Appraisals Comp Sales		





Home User Area Paperts Actions Admin Links

Welcome: RWUDev [Change Password]

[Logout] Search Projects in RWM System Select Origination Type District/Item Number: 6 - Covington --Status: CAIL Active C Closed Inactive Search Cancel Search 29 Projects found. **⊞** 6-202.00-SYP **⊞** 6-204.00-SYP **⊞** 6-273.00-SYP **⊞** 6-344, 11-SYP **⊞** 6-344.21-SYP **⊞** 6-1049.00-SYP **⊞** 6-1054.00-SYP ⊕ 6-1059.00-SYP **⊞** 6-1061.00-SYP **⊞** 6-1062.00-SYP **⊞** 6-8000.11-SYP □ 6-8001.10-RWU Project Management Project Information Appraisals Comp Sales Parcels **=** 1250 (E) Appraisals Acquisitions **3** 77 Appraisals Acquisitions ⊞ 6-8001.10-SYP 

### HOME

### Mission Statement

To provide fair and equitable treatment of citizens, professional acquisition of right of way, orderly relocation of affected families, businesses, utilities and safety improvements to highway railroad crossings.

### **Acquisition Branch**

The Acquisition Branch processes all programming of projects for right of way activities. This includes secure contracts with right of way consultants, review and process right of way possultants. The Acquisition Branch conducts the district right of way offices, district attorneys and right of way consultants. The Acquisition Branch conducts oversight of right of way acquisition activities by district offices and consultants for compliance with policies and procedures of the Division. As well provide needed assistance for interpretation and application of these guidelines. The Acquisition Branch also maintain plans and parcel files for all active projects, provide direct technical assistance to users of the Division's online computer data base system and assist outside consultants with linking and troubleshooting.

### Appraisal Branch

The Constitution of Kentucky states that no one's property shall be taken or applied to public use without payment of just compensation. Just compensation is best measured through an orderly and objective process rather than arbitrarily choosing a number based on subjective opinion. This is the appraisal process.

The Appraisal Branch implements the appraisal phase of the acquisition program on a statewide basis.

This includes prequalification of contract appraisers, contracting for appraisal services and then review of appraisal reports to ensure compliance with state and federal laws and policy and to confirm that proper appraisal procedures have been employed. The Appraisal Branch also receives, approves and distributes appraisals completed for the highway acquisition program. Technical training programs and guidance is also provided and, on occasion, appraisal work for other agencies is completed by the Appraisal Branch.

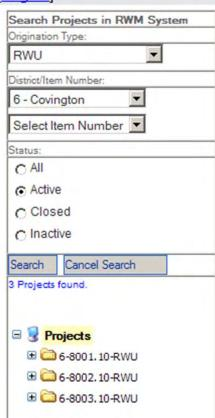




Home User Area Reports Actions Admin Links

Welcome: RWUDev [Change Password]

[Logout]



# HOME

## Mission Statement

To provide fair and equitable treatment of citizens, professional acquisition of right of way, orderly relocation of affected families, businesses, utilities and safety improvements to highway railroad crossings.

## **Acquisition Branch**

The Acquisition Branch processes all programming of projects for right of way activities. This includes secure contracts with right of way consultants, review and process right of way payments and condemnation requests from the district right of way offices, district attorneys and right of way consultants. The Acquisition Branch conducts oversight of right of way acquisition activities by district offices and consultants for compliance with policies and procedures of the Division. As well provide needed assistance for interpretation and application of these guidelines. The Acquisition Branch also maintain plans and parcel files for all active projects, provide direct technical assistance to users of the Division's online computer data base system and assist outside consultants with linking and troubleshooting.

# Appraisal Branch

The Constitution of Kentucky states that no one's property shall be taken or applied to public use without payment of just compensation. Just compensation is best measured through an orderly and objective process rather than arbitrarily choosing a number based on subjective opinion. This is the appraisal process.

The Appraisal Branch implements the appraisal phase of the acquisition program on a statewide basis.

This includes prequalification of contract appraisers, contracting for appraisal services and then review of appraisal reports to ensure compliance with state and federal laws and policy and to confirm that proper appraisal procedures have been employed. The Appraisal Branch also receives, approves and distributes appraisals completed for the highway acquisition program. Technical training programs and guidance is also provided and, on occasion, appraisal work for other agencies is completed by the Appraisal Branch.





Home elcome: RWUD	User Area	► Reports ►						
elcome: RWUD	The latest to be desired.	reports	Actions	Admin	•	Links	•	
hange Passwo	rdj							
ogout]								
Search Projects in RWM Origination Type:	System		8001.10-RWU	Road Nam				La reces
Select Origination 7	Type 🔻	County Name Project Description:	DRAINAGE Projec	UPN# t imported from	EMARS: the RWU System	# FEDERA	AL# S	STATE#
District/tem Number:	·							
6 - Covington	₩			Project Inf	formation			
	~							
Status:		Project Information	on					
C All		Project Manager:			Date Project Was Crea	ited: 6/22/2009 11	:11:01 AM	
<ul> <li>Active</li> </ul>		Type of Work:	Land Slides	-	Project Status:	Active	-	
C Closed		Description:			d from the RWU Syst			
C Inactive		post.	DIVAINAGE P	oject importe	d nom the RWO Syst	6111	~	
Search Cancel Sea	arch				Early Acquisition:			
1 Project found.		eMars Number:			Right of Way Clear?			
2.00		-	-		Utilities needs Relocat			
<< Back to Results		Auth# Seq	Phase					
□ Projects □ 6-8001.10-R					Plans Released?			
6-8001.10-	W.							
		TC-10	Add TC-10 Ir	nformation				
		Official Order	Add Official (	Order Information	n			
		Parcels	Add Parcel in	nformation				
		Parcel Number Mi Edit 1250 Ye		any Name/Last N	Name First Na A			
		Edit 77 N			onauli			
		in the second			*			
		•						
		Assignments	Assignments					
			Save					

# [Logout] Search Projects in RWM System Origination Type: RWU District/Item Number: 6 - Covington Select Item Number Status: CAIL Active Closed. Inactive Cancel Search Search 3 Projects found. □ Projects □ 6-8001, 10-RWU Project Management □ Parcels **±** (a) 1250 **±** 77

# HOME

## Mission Statement

To provide fair and equitable treatment of citizens, professional acquisition of right of way, orderly relocation of affected families, businesses, utilities and safety improvements to highway railroad crossings.

## Acquisition Branch

The Acquisition Branch processes all programming of projects for right of way activities. This includes secure contracts with right of way consultants, review and process right of way payments and condemnation requests from the district right of way offices, district attorneys and right of way consultants. The Acquisition Branch conducts oversight of right of way acquisition activities by district offices and consultants for compliance with policies and procedures of the Division. As well provide needed assistance for interpretation and application of these guidelines. The Acquisition Branch also maintain plans and parcel files for all active projects, provide direct technical assistance to users of the Division's online computer data base system and assist outside consultants with linking and troubleshooting.

## Appraisal Branch

The Constitution of Kentucky states that no one's property shall be taken or applied to public use without payment of just compensation. Just compensation is best measured through an orderly and objective process rather than arbitrarily choosing a number based on subjective opinion. This is the appraisal process.

The Appraisal Branch implements the appraisal phase of the acquisition program on a statewide basis.

This includes prequalification of contract appraisers, contracting for appraisal services and then review of appraisal reports to ensure compliance with state and federal laws and policy and to confirm that proper appraisal procedures have been employed. The Appraisal Branch also receives, approves and distributes appraisals completed for the highway acquisition program. Technical training programs and guidance is also provided and, on occasion, appraisal work for other agencies is completed by the Appraisal Branch.





Home User Area	▶ Reports ▶	Actions	Admin	Links	•
elcome: RWUDev					
hange Password]					
ogout]					
RWU System	County Name		Road Name UPN# EMARS# rted from the RWU System	≠ FEDERA	L# STATE#
strict/tem Number:	-	Pro	ect Information		
Select Item Number	Project Informati	ion			
C All	Project Manager:		Date Project Was Crea	ted: 6/22/2009 11:	11:01 AM
	Type of Work:	Land Slides	Project Status:	Active	-
C Closed	Description:		imported from the RWU Syste		<u></u>
Search Cancel Search	-	,	Early Acquisition:		
Project found.	eMars Number:		Right of Way Clear?		
< Back to Results			Utilities needs Relocati	on? 🗖	
Projects	Auth# Seq	Phase			
☐ 6-8001.10-RWU			Plans Released?		
■					
Parcels  1250 Appraisals	Location Informa	ation Add Route Informa	tion		
Acquisitions  To a comparison of the comparison	TC-10	Add TC-10 Informa	tion		
	Official Order	Add Official Order I	nformation		



☐ ☐ Projects

☐ 6-8001.10-RWU

☐ Project Management



# Right of Way & Utilities Management System

Actions Reports Home User Area Admin Links Welcome: RWUDev [Change Password] [Logout] Search Projects in RWM System Project Name 6-8001.10-RWU Road Name Origination Type: UPN# County Name EMARS# FEDERAL# STATE# -Project Description: DRAINAGE Project imported from the RWU System RWU Add/Edit Parcel Summary Information District/Item Number: Origination Type: RWU District: 6 Item Number: 6 - Covington 8001.10 Select Item Number Parcel Prefix: Parcel County: Test Boone Status: CAIL \*Parcel Number: 1250 Plan Sheet Number: Active Parcel Address Closed. Street Number: Street Name: 123 Elm St. Inactive City: State: -KY - Kentucky Cancel Search Zip Code: ZipCode Ext: Project found. << Back to Results Total Area of Parcel: 244 C Sq.Ft @ Acres

Project Information				
Appraisals Comp Sales	Area Severed			
☐ Carcels	Left Area:		C Sq.Ft C Acres	
□ 1250			- 0.51 - 1	
Appraisals	Right Area:		C Sq.Ft C Acres	
Acquisitions	Excess Purchased:		Sq.Ft Acres	
<b>⊞</b>	Total Area Severed:		C Sq.Ft C Acres	
	Buildings Acquired Nun	nber		
	Number of Commercial(C) Build	dings:		
	Number of Residential(R) Buildi	ings:		
	Number of Farm(F) Buildings:			
	Number of Storage(S) Buildings	5:		
	-			
	Sanitary System Type:	Select Sanitary System 🔻		
	Sanitary System Affected by Project:	C Yes C No		
	Basis of Determination:			
	☐ Deed			A
	Calculated			
	■ PVA			
	Other			
	-			Total Control





Home User Area	▶ Reports ▶	Actions	Admin	Links	•
elcome: RWUDev					
hange Password]					
ogout]					
RWU System	County Name		Road Name UPN# EMARS# rted from the RWU System	≠ FEDERA	L# STATE#
strict/tem Number:	-	Pro	ect Information		
Select Item Number	Project Informati	ion			
C All	Project Manager:		Date Project Was Crea	ted: 6/22/2009 11:	11:01 AM
	Type of Work:	Land Slides	Project Status:	Active	-
C Closed	Description:		imported from the RWU Syste		<u></u>
Search Cancel Search	-	,	Early Acquisition:		
Project found.	eMars Number:		Right of Way Clear?		
< Back to Results			Utilities needs Relocati	on? 🗖	
Projects	Auth# Seq	Phase			
☐ 6-8001.10-RWU			Plans Released?		
■					
Parcels  1250 Appraisals	Location Informa	ation Add Route Informa	tion		
Acquisitions  To a comparison of the comparison	TC-10	Add TC-10 Informa	tion		
	Official Order	Add Official Order I	nformation		





Home User Area Reports Actions Admin Links

Welcome: RWUDev [Change Password]

Parcels

[Logout] Search Projects in RWM System Origination Type: -RWU 6 - Covington -Select Item Number OAII Active C Closed C Inactive Search Cancel Search Project found. << Back to Results □ Projects □ 6-8001.10-RWU ☐ Project Management Project Information Appraisals Comp Sales

Project Name 6-8001.10-RWU Road Name
County Name UPN# EMARS# FEDERAL# STATE#
Project Description: DRAINAGE Project imported from the RWU System

## **Assignments**

Origination Type: RWU District: 6 Item Number: 8001.10

# Project Assignments

Project Assignments

First Name Last Name User Name Project Role Date Assigned St

	First Name	Last Name	User Name	Project Role	Date Assigned	Status
Edit	Jiminy	Cricket	Jiminy.Cricket	ROW Supervisor (D)	4/20/2009	Active
Edit	king	arthur	king.arthur	ROW Supervisor Alternate (D)	4/22/2009	Active

### Parcel Assignments

Parcel Assignments

Parcel Number	First Name	Last Name	<u>User Name</u>	Parcel Role	Date Assigned	Status
Edit 1250	Homer	Simpson	Homer.Simpson	Acquisition Agent (D)	4/20/2009	Active
Edit 1250	horace	horsecaller		Property Management Agent (D)	4/20/2009	Active
Edit 1250	Elmur	Fudd	Elmer.Fudd	Highway Design (Parcels) (D)	5/27/2009	Active
Edit 1250	Huckleberry	Finn	Huckleberry.Finn	Appraiser (D)	6/25/2009	Active

Note: Session expiration time is set to 20 minute(s). Please SAVE your work before session expires

1





Bight of Way & Utilities						
Right of Way & Utilities Home User Area	▶ Reports	Actions	► Admin		Links	
Icome: RWUDev	reports	Acuons	Admini		LIIKS	
ange Password]						
gout]						
rch Projects in RWM System		001.10-RWU	Road Name		The second second	
elect Origination Type	County Name	RAINAGE Project imp	UPN# orted from the RWU Syst	EMARS#	FEDERAL#	STATE#
ic/hem Number:			al - TC 62-20.C	=117		
- Covington	Comparable	dies Data Hait	10 02 20.0			Appraiser Name:
	County Number/	Select County 🕶	*Sale No:			Applaises rearre.
~	Name:	Select County				
5.2						
All	Property Addres	SS				
Active	Street Number:			Street Name		
Closed	City:		State:	Select Sta	ate Name	•
Inactive	Zip:					
arch Cancel Search						
roject found.	Ti and Acces		[a	Transf		
ojec roomo.	*Land Area:		Select Units			
Back to Results			_			
Projects	*Grantor:		*Grantee:			*Sale Date:
☐ 6-8001. 10-RWU	Deed Book/		*Indicated			*Date Inspected:
☐ Project Management	Page Number:		Price:			
Project Information	*Confirmed By:					*Confirmed Sale Price: \$
Appraisals Comp Sales	*Confirmed To:					*Current Assessed
						Value: \$
	Financing And Conditions:					-
	H&B Use			_		Zoning
	(Date of Sale):					(Date of Sale)
	Water Supply					
	(Describe): Sewage Disposal:					Utilities Available:
	Road Frontage:					Surface:
	Tobacco Allotment:					Other Allotments:
	Fencing:					
	Improvements Since Sale:					
						-
		AII	ocation and Contri	ibuting Value	s (Data of Sa	le)
	Tenancy	14-			7/2	
	Tenant Name:			Tenancy Terms:		Add
	Save Next Cano	el				
	- State   Guille					
	I					





Home User Area Paports Actions Admin Links

Welcome: RWUDev [Change Password]

[Logout] Search Projects in RWM System Origination Type: Select Origination Type histricy/tem Number 6 - Covington - $\overline{\mathbf{v}}$ OAII Active C Closed C Inactive Search Cancel Search Project found. << Back to Results □ Projects □ 6-8001.10-RWU ☐ Project Management Project Information Appraisals Comp Sales ☐ ☐ Parcels **=** 1250 Appraisals Acquisitions **±** 27

Project Name 6-8001.10-RWU Road Name
County Name UPN# EMARS# FEDERAL# STATE#
Project Description: DRAINAGE Project imported from the RWU System

### Appraisals

	Appraiser Name	Role Version	Date Assigned / Status		
Select	Huckleberry Finn		4/20/2009 6:24:30 PM		

### Appraiser Sheets - Data Collection

	Sheet Name	Sheet Description	Status
Edit	Sheet 01	Appraisal Report	Incomplete
Edit	Sheet 02	Property Description and Summary	Incomplete
Edit	Sheet 03	Photos and Sketches	Incomplete
Edit	Sheet 04	Sketch of Buildings	Incomplete
Edit	Sheet 05	Cost Approach BV	Incomplete
Edit	Sheet 06	Description and Cost of Buildings BV	Incomplete
Edit	Sheet 07	Income Approach BV	Incomplete
Edit	Sheet 08	Sales Comparison Approach BV	Incomplete
Edit	Sheet 09	Correlation and Allocation BV	Incomplete
Edit	Sheet 10	After Value Data	Incomplete
Edit	Sheet 11	Cost Approach AV	Incomplete
Edit	Sheet 12	Description and Cost Of Building AV	Incomplete
Edit	Sheet 13	Income Approach AV	Incomplete
Edit	Sheet 14	Sales Comparison Approach AV	Incomplete
Edit	Sheet 15	Correlation and Allocation AV	Incomplete
Edit	Sheet 16	Appraisal Recapitulation	Incomplete

### Reviewer Sheets - Data Collection

	Sheet Name	Sheet Description	Status
Edit	Review	Appraisal Review	Incomplete
Edit	Recapitulation	Appraisal Review Recapitulation	Incomplete

Note: Session expiration time is set to 20 minute(s), . Please SAVE your work before session expires.

4





Home User Area	► Reports ► Action	ns Admir				•
Icome: RWUDev	Reports Action	is Admi		Links		
ange Password]						
gout]						
erch Projects in RWM System	Project Name 6-8001.10-RWU County Name	Road Na UPN#	me EMA	DC# FF	DERAL#	STATE#
elect Origination Type	Project Description: DRAINAGE			re-	DEROLL	SIAILE
rict/tem Number:	Appraisal Sheet 1 T	C62-20.1				
- Covington	Parcel Number: 1250	-	Appraiser's Name:	Huckleberry	Finn	
-	*Appraisal Type: Total	Acquisition		•		
-	Total	Acquisition				
All	Property Address					
Active	Street Number: 300		StreetName	Pine St		
Closed			State:			
Inactive	City: Frankf	ort	State.	KY - Kentuc	ky	-
arch Cancel Search	Zip: 40503					
cancel Search roject found.	-					
	Occupant List					
Back to Results	Add Occupant					
Projects	Last Name/Company	First Name				
■ 6-8001.10-RWU	And the parties of th	Shaun				
	EditBauer	Eddie				
	Owner List Add Ow					
	Last Name/Company				me Phone V	Vork Phone Cell Ph
	Edit Woodruff	John 4342 te	est dr Frankfort KY	44332		
	Edit Maverick		est dr Frankfort KY	44332		
	<u>Edit</u> Prague	Czech 4342 te	est dr Frankfort KY est dr Frankfort KY	44332 44332		
	<u>Edit</u> Prague					
	<u>Edit</u> Prague	Czech 4342 te	est dr Frankfort KY			
	Edit Prague  Record of Contacts Add Co	Czech 4342 te ontact Event ne Contact Type Con	est dr Frankfort KY			
	Edit Prague  Record of Contacts Add Co  Last Name First Name	Czech 4342 te entact Event entact Event Contact Type Con Owner 6/24	est dr Frankfort KY			
	Edit Prague  Record of Contacts Add Co  Last Name First Name Edit Maverick Loner Edit Prague Czech	Czech 4342 te entact Event entact Event Contact Type Con Owner 6/24	est dr Frankfort KY  Itact Date  1/2009 12:00:00 AM			
	Edit Prague  Record of Contacts Add Co  Last Name First Name Edit Maverick Loner Edit Prague Czech  Print Co	czech 4342 te entact Event  ne Contact Type Con Owner 6/24 Attorney 6/16	est dr Frankfort KY ltact Date 1/2009 12:00:00 AM 5/2009 12:00:00 AM	44332		
	Edit Prague  Record of Contacts Add Co  Last Name First Name Edit Maverick Loner Edit Prague Czech  Value Conclusions	Czech 4342 te ontact Event  Contact Type Corr Owner 6/24 Attorney 6/16 ontact List	est dr Frankfort KY  lact Date  1/2009 12:00:00 AM  1/2009 12:00:00 AM		587	Sq.Ft 🔽
	Edit Prague  Record of Contacts Add Co  Last Name First Name Edit Maverick Loner Edit Prague Czech  Print Co  Value Conclusions  a) Value Before Acquisitio	Czech 4342 te ontact Event  Contact Type Con Owner 6/24 Attorney 6/16 Ontact List	est dr Frankfort KY  lact Date  1/2009 12:00:00 AM  2/2009 12:00:00 AM  Are:	44332  a Acquired  Simple R/W	587	Sq.Ft 💌
	Edit Prague  Record of Contacts Add Co  Last Name First Name Edit Maverick Loner Edit Prague Czech  Value Conclusions	Czech 4342 te ontact Event  Contact Type Con Owner 6/24 Attorney 6/16 Ontact List	est dr Frankfort KY  lact Date 1/2009 12:00:00 AM 2/2009 12:00:00 AM Are: Fee:	a Acquired Simple R/W anent Easement	587 4699	Sq.Ft V
	Edit Prague  Record of Contacts Add Co  Last Name First Name Edit Maverick Loner Edit Prague Czech  Print Co  Value Conclusions  a) Value Before Acquisitio	Czech 4342 te ontact Event  Contact Type Con Owner 6/24 Attorney 6/16 Ontact List	est dr Frankfort KY  lact Date 1/2009 12:00:00 AM 2/2009 12:00:00 AM Are: Fee:	44332  a Acquired  Simple R/W		
	Edit Prague  Record of Contacts Add Co  Last Name First Name Edit Maverick Loner Edit Prague Czech  Print Co  Value Conclusions  a) Value Before Acquisition: b) Value After Acquisition:	Czech 4342 te ontact Event  Contact Type Corr Owner 6/24 Attorney 6/16  Contact List  Contact List	est dr Frankfort KY  lact Date 1/2009 12:00:00 AM 2/2009 12:00:00 AM Are: Fee:	a Acquired Simple R/W anent Easement	4699	Sq.Ft 🕶
	Edit Prague  Record of Contacts Add Co  Last Name First Name Edit Maverick Loner Edit Prague Czech  Print Co  Value Conclusions a) Value Before Acquisition b) Value After Acquisition: c) Difference: d) Temporary Easement:	Czech 4342 te ontact Event  ne Contact Type Con Owner 6/24 Attorney 6/16  pritact List:  250000.0000  10000.0000  150000.0000	est dr Frankfort KY  lact Date 1/2009 12:00:00 AM 2/2009 12:00:00 AM Are: Fee:	a Acquired Simple R/W anent Easement	4699	Sq.Ft 🕶
	Edit Prague  Record of Contacts Add Co  Last Name First Name Edit Maverick Loner Edit Prague Czech  Print Co  Value Conclusions a) Value Before Acquisition b) Value After Acquisition: c) Difference: d) Temporary Easement: Total (c) + (d):	Czech 4342 te ontact Event  Contact Type Corr Owner 6/24 Attorney 6/16  Contact List  Con: 250000.0000  10000.0000  150000.0000  30000.0000	est dr Frankfort KY  lact Date 1/2009 12:00:00 AM 2/2009 12:00:00 AM Are: Fee:	a Acquired Simple R/W anent Easement	4699	Sq.Ft 🕶
	Edit Prague  Record of Contacts Add Co  Last Name First Name Edit Maverick Loner Edit Prague Czech  Print Co  Value Conclusions a) Value Before Acquisition b) Value After Acquisition: c) Difference: d) Temporary Easement: Total (c) + (d): Use Total Compensation of	Czech 4342 te ontact Event  Contact Type Corr Owner 6/24 Attorney 6/16  Contact List  Contact List	est dr Frankfort KY  lact Date 1/2009 12:00:00 AM 2/2009 12:00:00 AM Are: Fee:	a Acquired Simple R/W anent Easement	4699	Sq.Ft 🕶
	Edit Prague  Record of Contacts Add Co  Last Name First Name Edit Maverick Loner Edit Prague Czech  Print Co  Value Conclusions a) Value Before Acquisition b) Value After Acquisition: c) Difference: d) Temporary Easement: Total (c) + (d):	Czech 4342 te ontact Event  Contact Type Corr Owner 6/24 Attorney 6/16  Contact List  Con: 250000.0000  10000.0000  150000.0000  30000.0000	est dr Frankfort KY  lact Date 1/2009 12:00:00 AM 2/2009 12:00:00 AM Are: Fee:	a Acquired Simple R/W anent Easement	4699	Sq.Ft 🕶
	Edit Prague  Record of Contacts Add Co  Last Name First Name Edit Maverick Loner Edit Prague Czech  Print Co  Value Conclusions a) Value Before Acquisition b) Value After Acquisition: c) Difference: d) Temporary Easement: Total (c) + (d): Use Total Compensation of	Czech 4342 te ontact Event  Contact Type Corr Owner 6/24 Attorney 6/16  Contact List  Con: 250000.0000  10000.0000  150000.0000  30000.0000	est dr Frankfort KY  lact Date 1/2009 12:00:00 AM 2/2009 12:00:00 AM Are: Fee:	a Acquired Simple R/W anent Easement	4699	Sq.Ft 🕶
	Edit Prague  Record of Contacts Add Co  Last Name First Name Edit Maverick Loner Edit Prague Czech  Print Co  Value Conclusions a) Value Before Acquisition b) Value After Acquisition: c) Difference: d) Temporary Easement: Total (c) + (d): Use Total Compensation of	Czech 4342 te ontact Event  Contact Type Corr Owner 6/24 Attorney 6/16  Contact List  Contact List	Are:    Perm   Tem	a Acquired Simple R/W anent Easement	4699	Sq.Ft 🕶
	Edit Prague  Record of Contacts Add Co  Last Name First Name Edit Maverick Loner Edit Prague Czech  Print Co  Value Conclusions a) Value Before Acquisition b) Value After Acquisition: c) Difference: d) Temporary Easement: Total (c) + (d): Use Total Compensation of	Czech 4342 te ontact Event  Contact Type Corr Owner 6/24 Attorney 6/16  Contact List  Con: 250000.0000  10000.0000  150000.0000  30000.0000	Are:    Perm   Tem	a Acquired Simple R/W anent Easement	4699	Sq.Ft 🕶
	Record of Contacts  Add Co  Last Name First Name Edit Maverick Loner Edit Prague Czech  Print Co  Value Conclusions a) Value Before Acquisition: b) Value After Acquisition: c) Difference: d) Temporary Easement: Total (c) + (d): Use Total Compensation of Inspection Dates:	Czech 4342 te ontact Event  Contact Type Corr Owner 6/24 Attorney 6/16  Contact List  Contact List	Are: Fee 3 Perm Tem	a Acquired Simple R/W anent Easement porary Easement	4699 4801	Sq.Ft 🕶
	Edit Prague  Record of Contacts Add Co  Last Name First Name Edit Maverick Loner Edit Prague Czech  Print Co  Value Conclusions a) Value Before Acquisition b) Value After Acquisition: c) Difference: d) Temporary Easement: Total (c) + (d): Use Total Compensation of	Czech 4342 te ontact Event  Contact Type Corr Owner 6/24 Attorney 6/16  Contact List  Contact List	Are: Fee 3 Perm Tem	a Acquired Simple R/W anent Easement	4699	Sq.Ft 🕶
	Record of Contacts  Add Co  Last Name First Name Edit Maverick Loner Edit Prague Czech  Print Co  Value Conclusions a) Value Before Acquisition: b) Value After Acquisition: c) Difference: d) Temporary Easement: Total (c) + (d): Use Total Compensation of Inspection Dates:	Czech 4342 te ontact Event  Contact Type Corr Owner 6/24 Attorney 6/16  Contact List  Contact List	Are: Fee 3 Perm Tem	a Acquired Simple R/W anent Easement porary Easement	4699 4801	Sq.Ft 🕶
	Record of Contacts  Add Co  Last Name First Name Edit Maverick Loner Edit Prague Czech  Print Co  Value Conclusions a) Value Before Acquisition: b) Value After Acquisition: c) Difference: d) Temporary Easement: Total (c) + (d): Use Total Compensation of Inspection Dates:	Czech 4342 te ontact Event  Contact Type Corr Owner 6/24 Attorney 6/16  Contact List  Contact List	Are: Fee 3 Perm Tem	a Acquired Simple R/W anent Easement porary Easement	4699 4801	Sq.Ft 🕶
	Record of Contacts  Add Co  Last Name First Name Edit Maverick Loner Edit Prague Czech  Print Co  Value Conclusions a) Value Before Acquisition b) Value After Acquisition: c) Difference: d) Temporary Easement: Total (c) + (d): Use Total Compensation of Inspection Dates:  Contingent and Limiting Co	Czech 4342 te ontact Event  Contact Type Corr Owner 6/24 Attorney 6/16  Contact List:  Con: 250000.0000  10000.0000  150000.0000  30000.0000  6/17/2009 12:00  Conditions	Are: Perm Tem  Check  Check  Check  Catherina Frankfort KY  Are: Fee 3  Perm Tem  Check  Check  Check  Check  Check  Catherina Frankfort KY  Are: Fee 3  Perm Tem  Check  Check	a Acquired Simple R/W sanent Easement porary Easement	4699 4801	Sq.Ft
	Record of Contacts  Add Co  Last Name First Name Edit Maverick Loner Edit Prague Czech  Print Co  Value Conclusions a) Value Before Acquisition: b) Value After Acquisition: c) Difference: d) Temporary Easement: Total (c) + (d): Use Total Compensation of Inspection Dates:	Czech 4342 te ontact Event  Contact Type Corr Owner 6/24 Attorney 6/16  Contact List:  Con: 250000.0000  10000.0000  150000.0000  30000.0000  6/17/2009 12:00  Conditions	tact Date W2009 12:00:00 AM W2009 12:00:00 AM Fee 3 Perm Tem  Chec	a Acquired Simple R/W sanent Easement porary Easement	4699 4801	Sq.Ft 🕶





	Reports Actions	Admin	Links		
/elcome: RWUDev					
hange Password					
ogout]					
Search Projects in RWM System	Project Name 6-8001.10-RWU	Road Name			
Origination Type:	County Name	UPN# EMARS#	FEDERAL#	STATE#	
Select Origination Type	Project Description: DRAINAGE Project in	ported from the RWU System			
istrict/tem Number:	Appraisal Sheet 2 General	Data and Property Descri	tpion TC 62-20.2		
6 - Covington	Label				
~	Parcel Number:	1 Parcel Appraiser's Name:		ryan	Label
atus:	_				
C All	*County Value: \$15,000.00	*City Value: \$14,000.00	*Zoning: residential		
<ul> <li>Active</li> </ul>					
Closed	*Present Use: asdf	*Highest Best Use:	residential		
nactive	*Location and Neighborhood Remarks (Di	iscuss only itmes pertinent to subject pro-	perty not included in Sales	Report)	
	asdfasdf asdfasdf asdfa sdf as			( Caparil	
earch Cancel Search	asd fasdf asdf asdf asdf asd fa				
Project found.	a dsfa sdfasd fas dfasd dsf		-1		
Back to Results					
Projects	Physical Characteristics Item Type	to a section of the s			
□ □ 6-8001.10-RWU	Street/Road	Lesse Information Add Le			
Project Management		Fulls	ame		
☐ Carcels	Curb	Edit/View Details KFC Edit/View Details Bob I	Jone		
□ □ 1250	Walks	Edit view Details Bob i	чоре		
Appraisals	Storm Sewer:	Five year Sales Record/L	ast Source Add Bus Y	ear Sales Record	
Acquisitions					
□ 27	Water Supply:		nteeName TilleDate ry Potter 2/20/2009	DeedBookPag asdf	\$45,000.0
Appraisals	Gas	Edit de Sililai Hail	12:00:00 AM	asui	\$45,000.0
Acquisitions	Electric	Edit Harry Poter Joe	Camel 5/22/2009	asdfasdf	\$550,000
	Sawaga Diapagal		12:00:00 AM		
	Sewage Disposal	Deed Book/Page Number:	asdfasdf		
	Drainage				
	Other Utilities	Other Physical Characteris	Add Other Physical Cha	racteristics	
	Road Frontage 0.000	ltern/lame	ltemType		
	The state of the s	Edit testPhysicalChar			
	Road Surface	Edit testPhysicalChar2	testPhysicalChar2		
	Tobacco Allotment				
	Other Allotments				
	Land Classification:				
		Add Land Classification			
		gFactor Area AreaUOM Composit		ingValue	
	Edit North Half 2.7 Edit South Half 4.4	44.000 AC 44 5.600 AC 4.4	44.0000 \$44.00 4.4000 \$4.40		
	Land Topology: (L)Level (SR)Slightly Roll		4.4000 34.40		
	Land Quality: (E)Excellent (VG)Very Good	(G)Good (P)Poor			
			1		
		plicable) Subjects Land Class Rating is:			
	Area Total: \$49.60 Comp	posite Total \$0.98			
	Area Total: \$49.60 Comp				
	Area Total: \$49.60 Comp	posite Total \$0.98			
	Area Total: \$49.60 Comp	posite Total \$0.98			
	Area Total: S49.60 Comp (if applicable) Area Total: S48.40 Area	Total \$0.98  Add Site Improvements	iUniiCos Siialmprovem	eniCosirlew	
	Area Total: S49.60 Comp (if applicable) Area Total: S48.40 Area	Total \$0.98	IUnitGos SiteImprovem \$1.00	eniCosirlew	
	Area Total: S49.60 Complifing S49.60 Area  Site Improvements  SiteImprovement	Add Site Improvements		eniCosiriew	
	Area Total: S49.60 Complifing S49.60 Area  Site Improvements  SiteImprovement	Add Site Improvements		entCostrtew	
	Area Total: \$49.60 Complifing S49.60 S48.40 Area  Site Improvements  Siteiroprovements Siteirop Edit 1 1.000	Add Site Improvements  rovementQuantity SiteImprovement \$1,00	\$1.00		
	Area Total: S49.60 Complete S49.60 Site Improvements	Add Building  Add Building BuildingUs	\$1.00		





Right of Way & Utilities Management System Links Home User Area Reports Actions Admin Welcome: RWUDev [Logout] 6-8001.10-RWU Search Projects in RWM System Project Name Road Name Origination Type: County Name UPN# EMARS# FEDERAL# STATE# Select Origination Type Project Description: DRAINAGE Project imported from the RWU System District/Item Number: Acquisition Home Page Select District **Acquisition Agent** Name Role Date Assigned Status: Select Foghorn Leghorn Acquisition Agent 03/15/2008 O All 03/15/2008 Select Jiminy Cricket **Acquisition Agent** Active O Closed No. of Documents: 12 Foghorn Leghorn Inactive Acquisition Documents for Parcel 012 Add New Document Search Cancel Search Sheet Name Version Status 1 Project found. Sheet Description Date Select Foghorn Leghorn MAR - Minor Acquisition V1 Locked 08/15/2007 Print << Back to Results MAR - Minor Acquisition V2 Select **Jiminy Cricket** Incomplete 05/15/2008 Print □ Projects Parcel Summary Locked Select Foghorn Leghorn 8/15/2007 Print □ 6-8001.10-RWU Locked Select Foghorn Leghorn Offer to Purchase V 1 8/15/2007 Print ■ Project Management **Jiminy Cricket** Offer to Purchase V2 05/20/2008 Locked Print ☐ ☐ Parcels Foghorn Leghorn Locked 8/15/2007 Select V1 MOU - Memorandum of Understanding Print □ □ M12 **Jiminy Cricket** MOU - Memorandum of Understanding V2 Locked 5/20/2008 Select Print Appraisals Foghorn Leghorn **Adminastrative Settlement** Locked 8/15/2007 Select V1 Print Acquisitions Condemnation Pay Statement 5/20/2008 Select **Jiminy Cricket** V 1 Locked Print Select Foghorn Leghorn **Record of Contacts** Print Appraisals **Record of Contacts** Select **Jiminy Cricket** Print Acquisitions Select Jiminy Cricket Notice of Excess Purchase Locked 08/15/2007 Print **Print Owners Packet** Print Blank Form **Acquisition Scanned Documents Filter** Filter Document Import/Scan Date: Document Type: To: 1 From: Document Creator **Import New Document** Submit Record Found Document File Name Project Number Select

cquisition -	Minor Acc	quisition Re	view (MAR)				
arcel Number:		Minor Acquisitio	n Review > \$10,000		Version Number:		
Fee Simple (Ex		cel Information Page	d Amount Total				
30 Calc SF	X \$2.00	And the second s	Select		Total Fee Simple:	= Calculat	ed
PS PS		Calcula		_			
Easement (En		cel Information Page	Extended Amount To	tol			
Permanent 30 Calc Temporary 10 Calc	SF X 5	2.00 X 50 % X 20%	\$60.00	Select	Total Easement:	= Calcula	ited
PS PS	PS X	A. 20%	Calculated				
nprovements:				-		=	
ite Improvements:						=	
Cost to Cure:					- 1	=	
oust to oute.							
					Total:	= Calcula	ted
					Use Rounded:	= Calcula	ted
eneral							
emarks:							
equisition Agent:			Date	e Completed:		1111	
ecommended	Approved By		Арр	roved Amount:			
	Approved D	V-		roved Date:			

Calculate Print Minor ACQ Review Print Minor ACQ Review W/O Remarks

Save

Save/Exit Cancel

	y Par	cel County:						
Parcel Detail Name:	200T12-A-S2 Righ	t of Entry Date:						
Property Owners	Add Owners							
Owner					Ph	one Numbers		_
Last Name/Company	First Name	SSN	FEIN	Work	Home		Cell	
PS Address	PS City	State	Zip	Minor Y/N	State Emp	loyee Y/N	State Agency+ (If Joint)	Emp. N
<u>Owner</u>	-		FEIN		Ph	one Numbers	in 1 1 1	
Last Name/Company	First Name	SSN		Work	Home		Cell	
Address	City	State	Zip	Minor Y/N	State Empl	lovee Y/N	State Agency+	E no. N
				IIIIIIIIII			(If Joint)	
Owners Offer Offer Date:	Add Lessee	unt Offered:		Amoun	t Asked:			
_essee	The state of the s	Address	City		State Z		Phone	- 100
	Last Name			2	Sheet 2 SI	heet 2	Sheet 2	Se
Lessee First Name Sheet 2	Sheet 2	Sheet 2	Sheet					Se
First Name Sheet 2		Add Encumbrance	ook Type Feed Box	Book\Page No. ok 643 Page 400 ok 1234 Page 34	Recorded Date	elect		Se
Encumbrances o  ID EncumbranceType  1 Mortgage 2 Tax Lein  Encumbrance Ho	n Subject Property  Held By  5/3 bank Fayette County	Add Encumbrance	ook Type E ged Boo aster Boo	Book\Page No. ok 643 Page 400	Recorded Date 07/03/75 S 06/17/08 S	elect elect elect		Se
First Name Sheet 2  Encumbrances o  ID Encumbrance Type  1 Mortgage	n Subject Property  Held By  5/3 bank Fayette County	Add Encumbrance	ook Type Eed Boo	Book∖Page No. ok 643 Page 400 ok 1234 Page 34	Recorded Date 07/03/75 S 06/17/08 S	elect elect elect	Phone 859 222-222 859 333-333	Se Se

Projecitem Name:	5-21-SYP 5	YP	Ç	RoadName (Route #):	Shar	ktooth	Road (Ky 12	52) SYP		SYP		
	Jefferson	SYP							Federal #:	BRZ 0503 (466)	State #	SYP
	Reconstruct (2006BOPC)		B Ran	nps to I-265 Including A								10 KY 155.

# Offer to Purchase Letter (Entire Acquisition)

Save

Cancel

Date	e: System Timestamp		Offer Date:	- Eco
RE:	Offer to Purchase Pa	rcel Number: Parc	el Number	
	County	County #	Road Name	
	MARS Project #	Federal #	Item Number	
Dear	All Name	s of Owners		
Your	Property is needed fo	Construction of		
		Project Description		
			et information and the E	
	eflected by the attache			Offer
signi deliv exce We v	ing the conveyance agreery of the check, any nept an easement of rec	eement, a check will nortgage, lien, tax ass ord, will have to be re	erest must sign a deed be issued for a closing sessment, or other enceleased.  by have regarding this ac	, Before umbrance,
Your	s truly,			
	Right Of Way Agent	, Right of Way Agen	t	
(Com	ipany or KYTC)			

Print Letter

Projectem Name:	5-21-SYP SYP	5	RoadName (Route #):	Shar	ktooth	Road (Ky 12)	62) SYP		SYP		
Projectem Name: County Name:	Jefferson SYP	056	UPN:	FD52	SYP	Emars #:	36396012USYF	Federal #:	BRZ 0503 (466)	State #	SYP
Project Description:	Reconstruct I-64 V (2006BOPC) SYP	VB Rai	nps to I-265 Including A	uxilar	y lanes	on I-64 WB 1	from KY 1819 to	I-265 and Au	ixilary lanes on I	265 from I-6-	10 KY 155.

# Offer to Purchase Letter (Partial Acquisition)

Submit

Save

Cancel

Date	: System Timestamp		Offer Date:	
RE:	Offer to Purchase Pa	rcel Number: Parc	el Number	
	County	County #	Road Name	
	MARS Project #	Federal #	Item Number	
Dear	All Name	s of Owners		
. A I	portion of your proper	ty is needed for Cons	struction of	
		Project Description		
0.00			et information and the B	
and A	After Value appraisal n	nethod as required b	y state law (KRS 416.660)	).
signi deliv exce We w	ing the conveyance ago ery of the check, any nept an easement of rec	reement, a check will nortgage, lien, tax as ord, will have to be re	erest must sign a deed. I be issued for a closing sessment, or other ence eleased. By have regarding this ac	. Before umbrance,
	Right Of Way Agent	, Right of Way Agen	nt	
(Com	ipany or KYTC)			

Print Letter

Projectem Name:	5-21-SYP	SYP	45	RoadName (Route #):	Shar	ktooth	Road (Ky 12)	62) SYP		SYP		
County Name:	Jefferson	SYP	056	UPN:	FD52	SYP	Emars #:	36396012USYF	Federal #:	BRZ 0503 (466)	State #	SYP
Project Description:	Reconstruct (2006BOPC)		/B Rar	nps to I-265 Including A	uxilar	y lanes	on I-64 WB 1	from KY 1819 to	1-265 and Au	ixilary lanes on I-	265 from I-64	to KY 155.

# Offer to Purchase Letter (With Remnant)

		100000000000000000000000000000000000000	
Date: System Timestamp		Offer Date:	111
RE: Offer to Purchase Pa	rcel Number: Parc	el Number	
County	County #	Road Name	
MARS Project #	Federal #	Item Number	
Dear All Names	of Owners		
A portion of your property	is needed for Constr	ruction of	
P	roject Description		
It has been valued on the ba			ore
and After Value appraisal m			Offer
As Reflected by the attached This offer includes compen-	sation for all items s	pecifically noted in the app	praisal
report provided to you. This personal property, a tenant-			A STATE OF THE STA
As a result of this acquisition identified as an uneconomic			
road, you may wish to includ	le the sale f this rem	ainder to the Commonwe	alth. If
you elect to convey the Unec and the Uneconomic Remnai			or way
To convey this property, all p			
delivery of the check, any me except an easement of reco	ortgage, lien, tax ass	essment, or other encum	
We will be glad to answer an and our procedures.	y questions you may	nave regarding this acqu	isition
Yours truly,			
100.0			
Dight Of Way Agent			
(Company or KYTC)	, Right of Way Agen	t	
(accorpant) or received			
1			

Cancel

Print Letter

Save

Submit

Projecttem Name:	5-21-SYP SYP	5	RoadName (Route #):	Shar	ktooth	Road (Ky 12)	62) SYP		SYP		
Projectem Name: County Name:	Jefferson SYP	056	UPN:	FD52	SYP	Emars #:	36396012USYF	Federal #:	BRZ 0503 (466)	State #	SYP
Project Description:	Reconstruct I-64 ( (2006BOPC) SVP	VB Rai	mps to I-265 Including A	uxilar	y lanes	on I-64 WB 1	from KY 1819 to	I-265 and Au	ixilary lanes on I	265 from I-6	4 to KY 155.

# Offer to Purchase Letter (MAR)

Date	e: System Timestamp		Offer Date:	and
RE:	Offer to Purchase Pa	rcel Number: Parce	el Number	
	County	County #	Road Name	
	MARS Project #	Federal #	Item Number	
Dear	All Name	s of Owners		
Your	Property is needed fo			
It ba		Project Description	t information obtained from	
	imented sales.	asis of current marke	t information obtained from	
	Offer for the propery is		offer includes compensation t	
signi deliv exce We v	ing the conveyance agr ery of the check, any n ept an easement of rec	eement, a check will nortgage, lien, tax ass ord, will have to be re	erest must sign a deed. After be issued for a closing. Before essment, or other encumbran eased.	ce,
Your	s truly,			
	Right Of Way Agent	, Right of Way Agent		
(Com	pany or KYTC)			

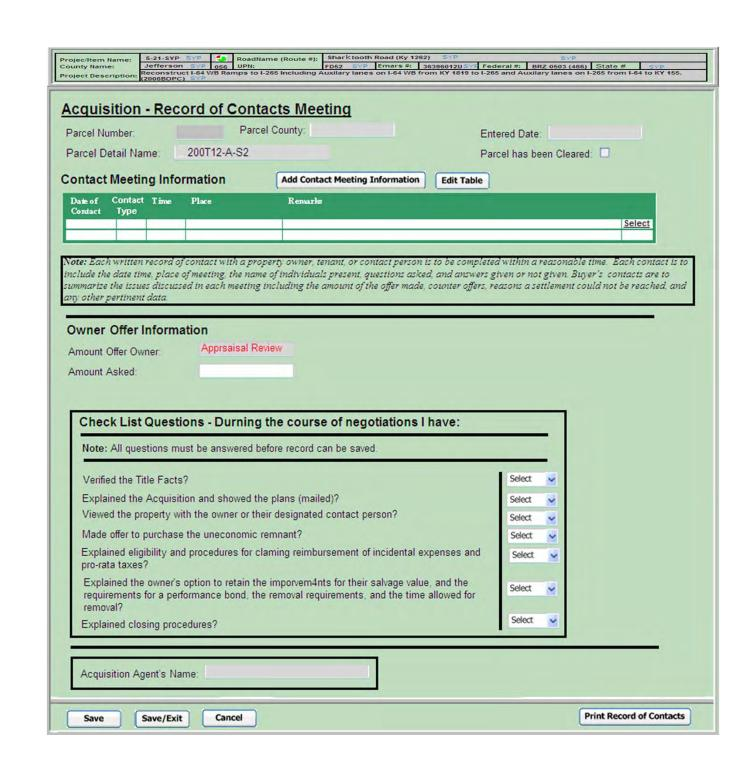
Cancel

Print Letter

arcel Number arcel Detail I		Parcel Co	ettiements			
arcel Detail I		Parcel Co				
	Name: 200T1		ounty:	Project Mar	nager:	~
		2-A-S2				
roject Numbe	r:		<b>~</b>	Completion	Date:	
Property	Owners					
	- Alberta Carrier		COLUMN TO THE PARTY OF THE PART		Offer Date:	Offer to Purchase
Last Name	First Na	ne Addr	ess	7	Amount Offered:	Review Or Mar
Duck PS	Donald	PS PS				Record of Contacts
Scrooge Fudd	Ebenezer Elmer				Amount Asked:	Record of Contacts
Cricket	Jiminy				Increase Amount:	Calculation
Acme Brush C Duck	Daffy			~		
Lessee						
				-		
Last Name	First Na	me Addr	ress	<u></u>		
Duck PS	Donald	PS PS				
Scrooge	Ebenezer					
Fudd Cricket	Elmer Jiminy					
Acme Brush	Company Daffy					
Duck	Duly	_				
Description of	Negotiations:					
Description of	Negotiations:					
Description of	Negotiations					
Description of	Negotiations					
Description of	Negotiations					
Description of						
Description of	Acquisition					
Description of		s a settlement	)			
Description of	Acquisition	s a settlement)	)			
Description of	Acquisition	s a settlement)	)			
Description of	Acquisition	s a settlement)	)			
Description of	Acquisition	s a settlement)	)			
Description of Remarks (Re	Acquisition:		)			
Description of Remarks (Re	Acquisition:	s a settlement	)	Director:		
Description of Remarks (Re	Acquisition: ason why there wa			Director:		proval Date:
Description of Remarks (Re-	Acquisition: ason why there wa					
Description of Remarks (Re- Aquisition Bra	Acquisition: ason why there wa			Approve:		
Description of Remarks (Re- Aquisition Bra	Acquisition: ason why there wa			Approve:		
Description of	Acquisition	s a settlement	)			

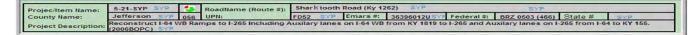
		83A	
rcel Number: Parcel County:	*******	11-14	
ee Simple:	Amount	Unit	
ermanent Easement:	PS	PS	
mporary Easement	PS	PS	
xcess Property in Fee Simple:	PS	PS	
stal Consideration to be Paid for the Property Convey	red: App Review or MAR	s	
Acquisi	ition Questions		
his consideration includes payment for any and all re hich may rais pursuant to KRS 416.70, and a cost -			assigns,
This is a total Acquisition.	page 1 pa		
<ul> <li>This is a partial Acquisition. The remaining</li> </ul>	property will have the follow	ring access to the Proposed highway imp	porvement:
Access as provided by the Departi responsibility of the Property Own		designated on the plans will be the sole ss is by permit).	
<ul> <li>Access at designated points as s</li> </ul>	shown on the plans (propose	d access is limited).	
No Access (proposed highway acc	cess is fully Controlled).		
The Remaining Property will be lar	ndlocked by this acquisition	1	
No Improvements are being acquired.			
<ul> <li>Improvements are being acquired. The dis</li> </ul>	position of the acquired imp	orvements will be as follows:	
The Cabinet receives titles to the in	mporvements.		
Owners agree to remove the same structure has been moved clear of	from the right of way as out the right of way and easem nts, the tennants must be a	Ivage value of \$ Salavge Value   the Pro lined in the building removal contract. When ent areas, the Property Owners regain the forded ample time to relocate prior to the	hen the e titles.
Addendum to Memorandu	m of Understandi	ng - Signs	
No sign is being acquired.			
One or more signs are being acquired.			
The Cabinet receives and retains ti	tle to each sign.		
<ul> <li>The Cabinet receives title to each sagrees to remove the same from the and the salvage value paid.</li> </ul>	sign, but for the salvage value Right of Way by Remov	e of \$ Salavge Value the Property Own at Date or forfeit both the recovery	ers of each sign
addition, the parties agree as follows:			
and the state of t			_
			~
Pavees Add Payee			
u, occ		Felephone SSN /FEID Amount of	
		Check	
Owner Owner			Select ^
Owner Des Rep			Select Select
	Total	al Amount of Checks: Calculated	5
		ALCOHOLOGICA CONTRACTOR	

Grantors Na	ame						
Held By		Book	Page No.	Dated	7		
Janice Lynn Birto	h	DB 12	P 239	12/25/200	4		
ee Simple I		Select Excess	Fee Simple			_	
Area Taken	Area Type (Unit)	Amount of Excess Appraisal	Remarks				
9,851,.0000	SF	\$100.00				Select Select	
Total Area		Total Amount					
Too Simula							
	Excess				To Stations		
From Station:	Excess				Fo Station:		_
From Station:	Excess				Fo Station:		_
Fee Simple I From Station: Possible Use: Remarks:	Excess			4	Fo Station:		
From Station: Possible Use:	Excess				Fo Station:		
From Station: Possible Use:	Excess				To Station:		
From Station: Possible Use:	Excess				Fo Station:		
From Station: Possible Use:	Excess				To Station:		
From Station: Possible Use:	Excess				Fo Station:		



Add Acquisition Re	ecord of Contact Info	<u>ormation</u>
Date of Contact:	THE STATE OF THE S	
Contact Type:	~	
Contact Time:	· · ·	
Place of Meeting:		
Owner Contact Attendees:	Add Owner Con	ntact
	First Name Last Na	ame
Other Attendees:		
Remarks: (Notes to record	the meeting detaile)	
		and the second s
		his list would include only people at the ner people that are at the meeting.
g, rioquionion rigor	n, o mai o macio, and any om	and the state of t
Su	bmit Cancel	
Note: * Means the	field is a required field.	

quisition - Como	demnation Pay Sta	atement	
arcel Number:	Parcel County:	Date Submitted to Central Office:	CICLO
	200T12-A-S2		
roject Number:		<u></u>	
Section 1	-	(To be	Completed by Acquisition Agent)
Grantor(s)	Notice of Excess Purchase	(Seller)	
Fee Simple Right of Way: Permanent Easements: Femporary Easement:	Calculation PS Calculation PS Calculation PS	Unit PS Before Value: PS After Value: PS Difference: Temporary Eastment:	Sheet 9/MAR Sheet 15 Calculation Sheet 16
	Custo das Name I	Total Offer:	Calculation
	proves: Supervisor Name U		
	ord of Posting Judgen	nent in County Court (To be Completed by	ROW Records and Billing Section
Section II Reco		nent in County Court (To be Completed by Before Value:	ROW Records and Billing Section
Section II Reco	ord of Posting Judgen	Before Value: After Value:	
		Before Value: After Value:	ROW Records and Billing Section
Section II Reco	ord of Posting Judgen	Before Value: After Value: Difference: Temporary Eastment: (Commissioner Award) Total And	Calculation
Section II Reco	ord of Posting Judgen	Before Value: After Value: Difference: Temporary Eastment:  (Commissioner Award) Total Articles	Calculation  ward: Calculation
Section II Reco	ord of Posting Judgen	Before Value: After Value: Difference: Temporary Eastment: (Commissioner Award) Total And	Calculation  ward: Calculation  y ROW Records and Billing Section
Section II Reco	ord of Posting Judgen	Before Value: After Value: Difference: Temporary Eastment:  (Commissioner Award) Total Art  (To be Completed by	Calculation  ward: Calculation  y ROW Records and Billing Section
Section II Reco	ord of Posting Judgen	Before Value: After Value: Difference: Temporary Eastment:  (Commissioner Award) Total And (To be Completed by Award Type: Total Verdict:	Calculation  ward: Calculation  y ROW Records and Billing Section
Amount:  /oucher Number: /oucher Number: /oucher Of Check:  Additional Award  Amount: /oucher Number: Check Number:	ord of Posting Judgen	Before Value: After Value: Difference: Temporary Eastment:  (Commissioner Award) Total And (To be Completed by Award Type: Total Verdict: Interest: Total Award:	Calculation  ward: Calculation  y ROW Records and Billing Section
Section II Reco	ord of Posting Judgen	Before Value: After Value: Difference: Temporary Eastment:  (Commissioner Award) Total And (To be Completed by Award Type: Total Verdict: Interest: Total Award: Court Refund:	Calculation  ward: Calculation  y ROW Records and Billing Section



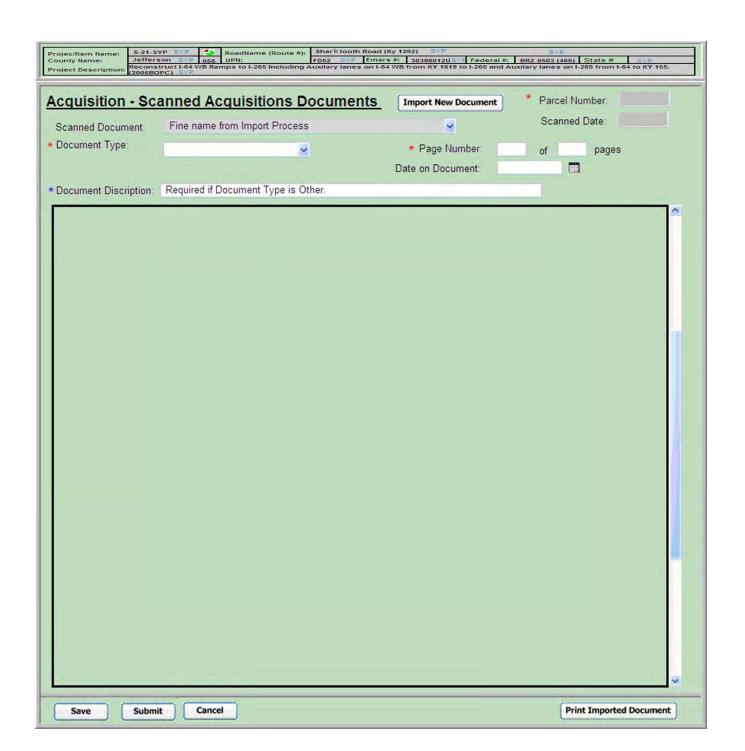
# **Acquisition Scanned Documents Filter**

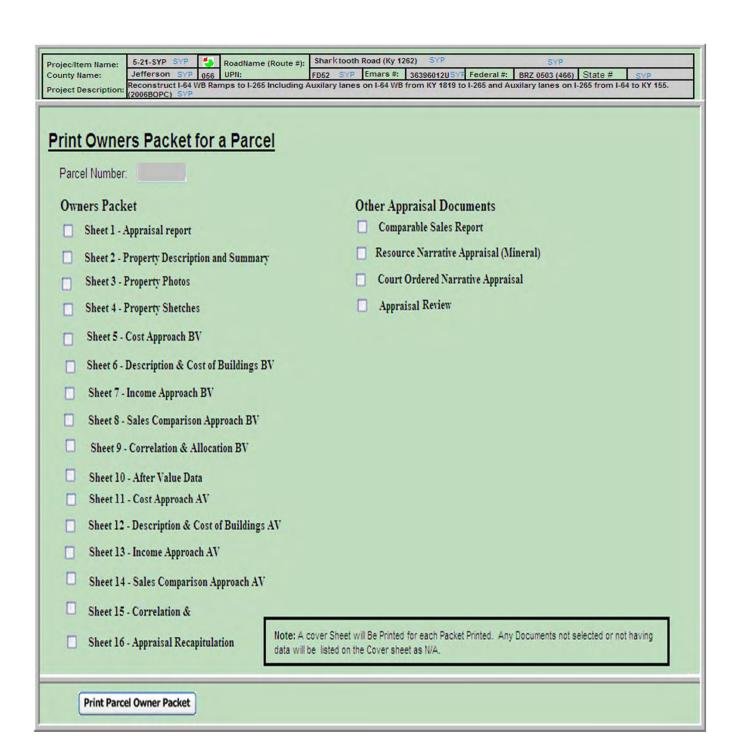


	Project Number	Document Creator	Parcel Number	Document File Name	Document Type	Document Import/Scan Date	Page 1 of x
View	12-0311.10	Bugs Bunny	028	12-0311.10 028 coal values (Just a sample of other type of doc	Other	12/15/2008	1 of 1
View	12-0311.10	Bugs Bunny	028	Project 12-0311.10 ACQ by Deed - Deed of Conveyance	Deed of Conveyance	12/15/2008	1 of 1
View	12-0311.10	Bugs Bunny	028	Project 12-0311.10 ACQ by Deed - Payment Summary TC-62-209 A	Payment Summary		
View	12-0311.10	Bugs Bunny	028	Project 12-0311.10 ACQ by Deed - Approved Copy of Admin Settle Memo	Admin Settlement Memo	12/15/2008	1 of 1
View	12-0311.10	Bugs Bunny	028	Project 12-0311.10 ACQ by Deed - Mem o of Understanding TC 62-83a	MOU Signed	12/15/2008	1 of 1
View	12-0311.10	Bugs Bunny	028	Project 12-0311.10 ACQ by Deed - Minutes or Res of Corp or Orig	Res of Corp or Org	12/15/2008	1 of 1
View	12-0311.10	Bugs Bunny	028	Project 12-0311.10 ACQ by Deed - Parcel Correspondence	Parcel Correspondence	12/15/2008	1 011
View	12-0311.10	Bugs Bunny	028	Project 12-0311.10 AC Q by Deed - Parcel Letters	Parcel Letters	12/15/2008	1 of 1
View	12-0311.10	Bugs Bunny	028	Project 12-0311.10 AC Q by Deed - Parcel Memos	Parcel Memos	12/15/2008	1 of 1
View	12-0311.10	Bugs Bunny	028	Project 12-0311.10 ACQ by Deed - Written Offer to Purchase	Written Offer to Purchase	12/15/2008	1 of 1
View	12-0311.10	Bugs Bunny	028	Project 12-0311.10 ACQ by Deed - Title Report W/Final Certificate	Title Report W/Final Cert	12/15/2008	1 of 1
View	12-0311.10	Bugs Bunny	028	Project 12-0311.10 ACQ by Deed - Other Title information	Other Title information	12/15/2008	1 of 1
View	12-0311.10	Bugs Bunny	028	Project 12-0311.10 ACQ by Deed - Releases of Mortgages	Releases of Mortgages	12/15/2008	1 of 1
View	12-0311.10	Bugs Bunny	028	Project 12-0311.10 ACQ by Deed - Liens	Liens	12/15/2008	1 of 1
View	12-0311.10	Bugs Bunny	028	Project 12-0311.10 ACQ by Deed - Affidavits of descent	Affidavits of descent	12/15/2008	1 of 1
View	12-0311.10	Bugs Bunny	028	Project 12-0311.10 AC Q by Deed - Wills	Wills	12/15/2008	1 of 1
View	12-0311.10	Bugs Bunny	028	Project 12-0311.10 ACQ by Deed - Parcel Summary - TC 62-83	Parcel Summary	12/15/2008	1 of 1
View	12-0311.10	Bugs Bunny	028	Project 12-0311.10 ACQ by Deed - Approved MAR & Value Ranges	Approved MAR	12/15/2008	1 of 1
View	12-0311.10	Bugs Bunny	028	Project 12-0311.10 ACQ by Cond - Cond Pay Statement TC62-21A	Cond Pay Statement	12/15/2008	1 of 1
View	12-0311.10	Bugs Bunny	028	Project 12-0311.10 ACQ by Cond - Parcel Summary - TC 62-83	Parcel Summary	12/15/2008	1 of 1
View	12-0311.10	Bugs Bunny	028	Project 12-0311.10 ACQ by Cond - Record of Contacts TC 62-77	Record of Contacts	12/15/2008	1 of 1
View	12-0311.10	Bugs Bunny	028	Project 12-0311.10 ACQ by Cond - Parcel Correspondence	Parcel Correspondence	12/15/2008	1 of 1
View	12-0311.10	Bugs Bunny	028	Project 12-0311.10 ACQ by Cond - Letters	Parcel Letters	12/15/2008	1 of 1
View	12-0311.10	Bugs Bunny	028	Project 12-0311.10 AC Q by Cond - Memos	Parcel Memos	12/15/2008	1 of 1
View	12-0311.10	Bugs Bunny	028	Project 12-0311.10 ACQ by Cond - Counters Proposals	Counters Proposals	12/15/2008	1 of 1
View	12-0311.10	Bugs Bunny	028	Project 12-0311.10 ACQ by Cond - Written Offer to Purchase	Written Offer to Purchase	12/15/2008	1 of 1
View	12-0311.10	Bugs Bunny	028	Project 12-0311.10 ACQ by Cond - Deed of Conv (Orig Right of Way Deed)	Deed of Conveyance	12/15/2008	1 of 1
View	12-0311.10	Bugs Bunny	028	Project 12-0311.10 ACQ by Cond - Title Report W/Final certificate	Title Report W/Final Cert	12/15/2008	1 of 1
View	12-0311.10	Bugs Bunny	028	Project 12-0311.10 ACQ by Cond - Other Title information (If Applicable)	Other Title information	12/15/2008	1 of 1
View	12-0311.10	Bugs Bunny	028	12-0311.10 028 coal values (Just a sample of other type of doc	Other	12/15/2008	1 of 1
View	12-0311.10	Bugs Bunny	028	12-0311.10 028 - Claim \$8 Payment receipt for pro-rata share of p-taxes	Claim \$8 Payment	12/15/2008	1 of 1
View	12-0311.10	Bugs Bunny	028	Property Owner Opinion Survey	Owner Survey	12/15/2008	1 of 1

Import New Document

Cancel





Right of Way	Parcel Inforr	natio	on		Utility Informa	ation			
Total Parcels	272								
1 diceis	Completed		Started	Completion Date		Completed		Started	Completion Date
Appraisals	161	of	169		Negotiated Starts	000	of	009	
Relocated	051	of	068		Agreements	000	of	009	
Deeds Signed	139				Relocated	000	of	009	
Suits Filed	001						=		
Right of Entry	001			15-Apr-05					
Parcels Cleared	140								

		Status Report	
Right if Way Pa			
tigitti tiaj i u	rcel Information	<u>on</u>	
Total Parcels:	PS		
	Completed:	Started:	Completion Date:
Appraisals:	App Review	of Assignment	App Review
Relocated:	-	of	
	24.772		-
Deeds Signed:	Number:		Completion Date:
Suits Filed:	ACQ PS		ACQ PS
Right of Entry:	ACQ PS		ACQ PS
Parcels Cleared:			
r diceis cicurcu.			
Utility Informat	<u>ion</u>		
	Completed:	Started:	Completion Date:
Negotiated Starts	1	of	
Agreements:		of	
Agreements.			

Submit

Cancel

## **RWMS Preconstruction Status Report** Right if Way Parcel Information Total Parcels: SYP Completed: Started: Completion Date: SYP SYP Appraisals: SYP Relocated: of SYP SYP SYP Number: Completion Date: Deeds Signed: SYP SYP SYP Suits Filed: SYP Right of Entry: SYP SYP Parcels Cleared: SYP SYP **Utility Information** Started: Completion Date: Completed: of SYP Negotiated Starts: SYP SYP Agreements: SYP SYP SYP SYP Relocated: SYP SYP Cancel

